Chapter 52

An Introduction to Ecology and the Biosphere

PowerPoint[®] Lecture Presentations for

Biology

Eighth Edition Neil Campbell and Jane Reece

Lectures by Chris Romero, updated by Erin Barley with contributions from Joan Sharp

Copyright © 2008 Pearson Education, Inc., publishing as Pearson Benjamin Cummings

Overview: The Scope of Ecology

- Ecology is the scientific study of the interactions between organisms and the environment
- These interactions determine distribution of organisms and their abundance
- Ecology reveals the richness of the biosphere


The Scope of Ecological Research

 Ecologists work at levels ranging from individual organisms to the planet Organismal ecology studies how an organism's structure, physiology, and (for animals) behavior meet environmental challenges






Fig. 52-2



Copyright © 2008 Pearson Education, Inc., publishing as Pearson Benjamin Cummings.



Copyright © 2008 Pearson Education, Inc., publishing as Pearson Benjamin Cummings.

- A population is a group of individuals of the same species living in an area
- Population ecology focuses on factors affecting how many individuals of a species live in an area



Copyright © 2008 Pearson Education, Inc., publishing as Pearson Benjamin Cummings.

- A community is a group of populations of different species in an area
- **Community ecology** deals with the whole array of interacting species in a community



Copyright © 2008 Pearson Education, Inc., publishing as Pearson Benjamin Cummings.

- An ecosystem is the community of organisms in an area and the physical factors with which they interact
- Ecosystem ecology emphasizes energy flow and chemical cycling among the various biotic and abiotic components



Copyright © 2008 Pearson Education, Inc., publishing as Pearson Benjamin Cummings.

- A landscape is a mosaic of connected ecosystems
- Landscape ecology deals with arrays of ecosystems and how they are arranged in a geographic region



Copyright © 2008 Pearson Education, Inc., publishing as Pearson Benjamin Cummings.

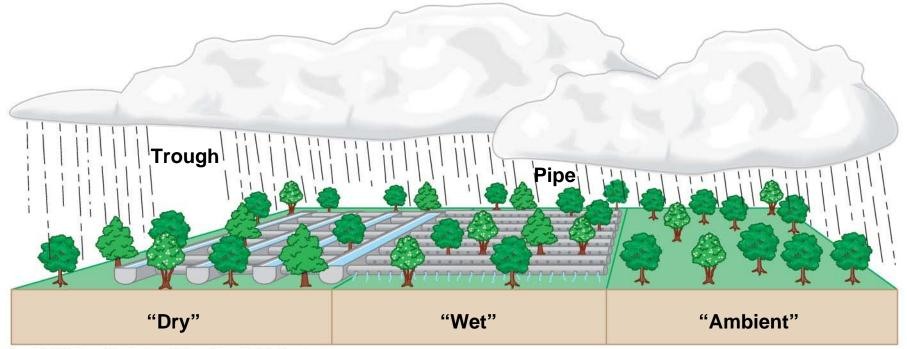
- The biosphere is the global ecosystem, the sum of all the planet's ecosystems
- Global ecology examines the influence of energy and materials on organisms across the biosphere



Copyright © 2008 Pearson Education, Inc., publishing as Pearson Benjamin Cummings.

Concept 52.1: Ecology integrates all areas of biological research and informs environmental decision making

- Ecology has a long history as a descriptive science
- It is also a rigorous experimental science



Copyright © 2008 Pearson Education, Inc., publishing as Pearson Benjamin Cummings.

Linking Ecology and Evolutionary Biology

 Events that occur in ecological time affect life on the scale of evolutionary time

Ecology and Environmental Issues

- Ecology provides the scientific understanding that underlies environmental issues
- Ecologists make a distinction between science and advocacy
- Rachel Carson is credited with starting the modern environmental movement with the publication of *Silent Spring* in 1962

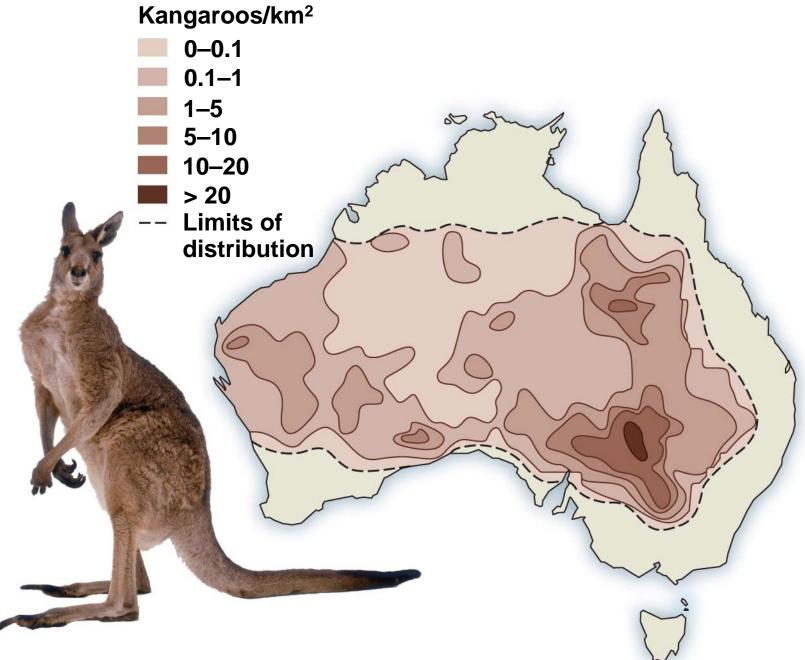
Fig. 52-4



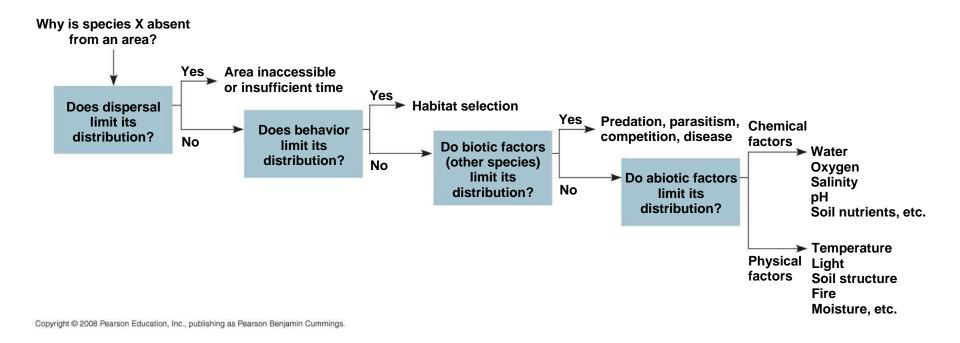
Copyright © 2008 Pearson Education, Inc., publishing as Pearson Benjamin Cummings.

Concept 52.2: Interactions between organisms and the environment limit the distribution of species

- Ecologists have long recognized global and regional patterns of distribution of organisms within the biosphere
- Biogeography is a good starting point for understanding what limits geographic distribution of species
- Ecologists recognize two kinds of factors that determine distribution: **biotic**, or living factors, and **abiotic**, or nonliving factors

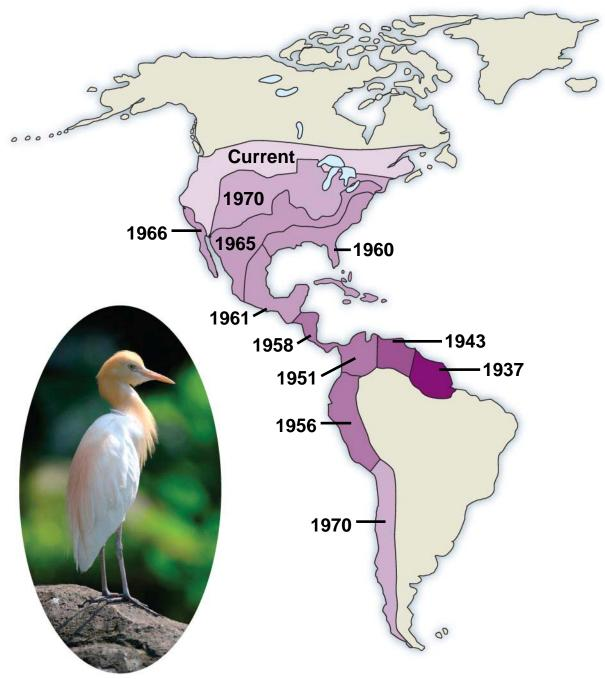


 Ecologists consider multiple factors when attempting to explain the distribution of species



- Dispersal is movement of individuals away from centers of high population density or from their area of origin
- Dispersal contributes to global distribution of organisms

 Natural range expansions show the influence of dispersal on distribution



Copyright © 2008 Pearson Education, Inc., publishing as Pearson Benjamin Cummings.

- Species transplants include organisms that are intentionally or accidentally relocated from their original distribution
- Species transplants can disrupt the communities or ecosystems to which they have been introduced

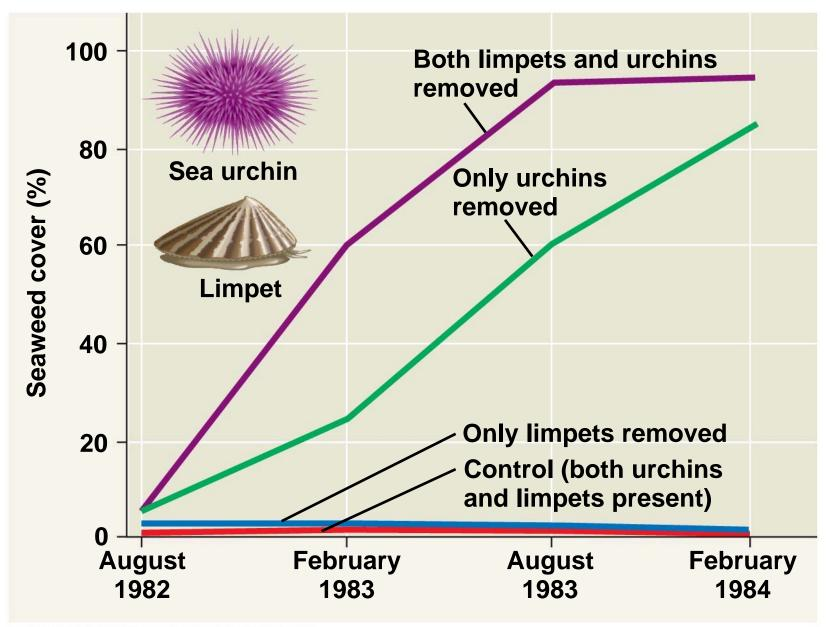
Behavior and Habitat Selection

- Some organisms do not occupy all of their potential range
- Species distribution may be limited by habitat selection behavior

- Biotic factors that affect the distribution of organisms may include:
 - Interactions with other species
 - Predation
 - Competition

Fig. 52-8

RESULTS



Abiotic Factors

- Abiotic factors affecting distribution of organisms include:
 - Temperature
 - Water
 - Sunlight
 - Wind
 - Rocks and soil
- Most abiotic factors vary in space and time

Copyright © 2008 Pearson Education, Inc., publishing as Pearson Benjamin Cummings

- Environmental temperature is an important factor in distribution of organisms because of its effects on biological processes
- Cells may freeze and rupture below 0°C, while most proteins denature above 45°C
- Mammals and birds expend energy to regulate their internal temperature

- Water availability in habitats is another important factor in species distribution
- Desert organisms exhibit adaptations for water conservation



- Salt concentration affects water balance of organisms through osmosis
- Few terrestrial organisms are adapted to highsalinity habitats

Sunlight

- Light intensity and quality affect photosynthesis
- Water absorbs light, thus in aquatic environments most photosynthesis occurs near the surface
- In deserts, high light levels increase temperature and can stress plants and animals

Fig. 52-9

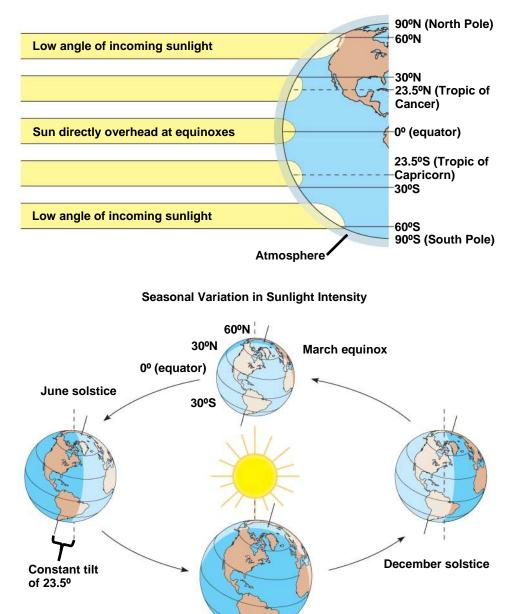


- Many characteristics of soil limit distribution of plants and thus the animals that feed upon them:
 - Physical structure
 - pH
 - Mineral composition

- Four major abiotic components of climate are temperature, water, sunlight, and wind
- The long-term prevailing weather conditions in an area constitute its climate
- Macroclimate consists of patterns on the global, regional, and local level
- Microclimate consists of very fine patterns, such as those encountered by the community of organisms underneath a fallen log

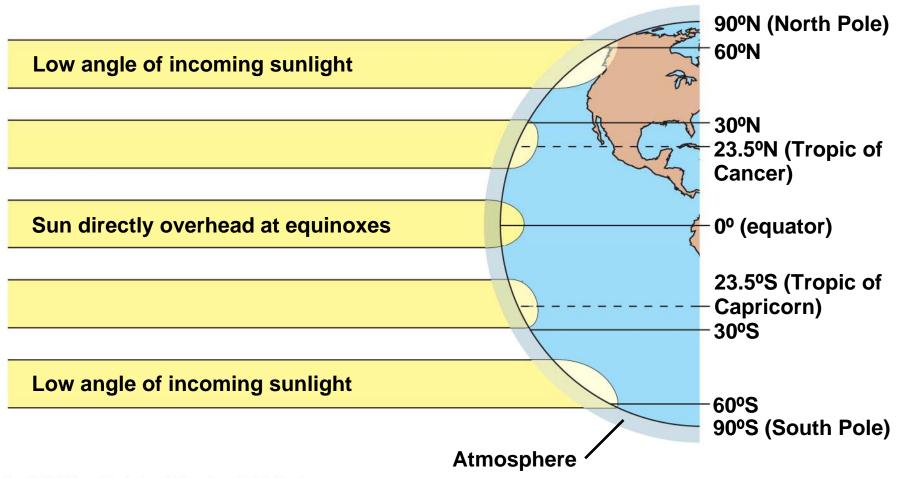
- Global climate patterns are determined largely by solar energy and the planet's movement in space
- Sunlight intensity plays a major part in determining the Earth's climate patterns
- More heat and light per unit of surface area reach the tropics than the high latitudes

Latitudinal Variation in Sunlight Intensity

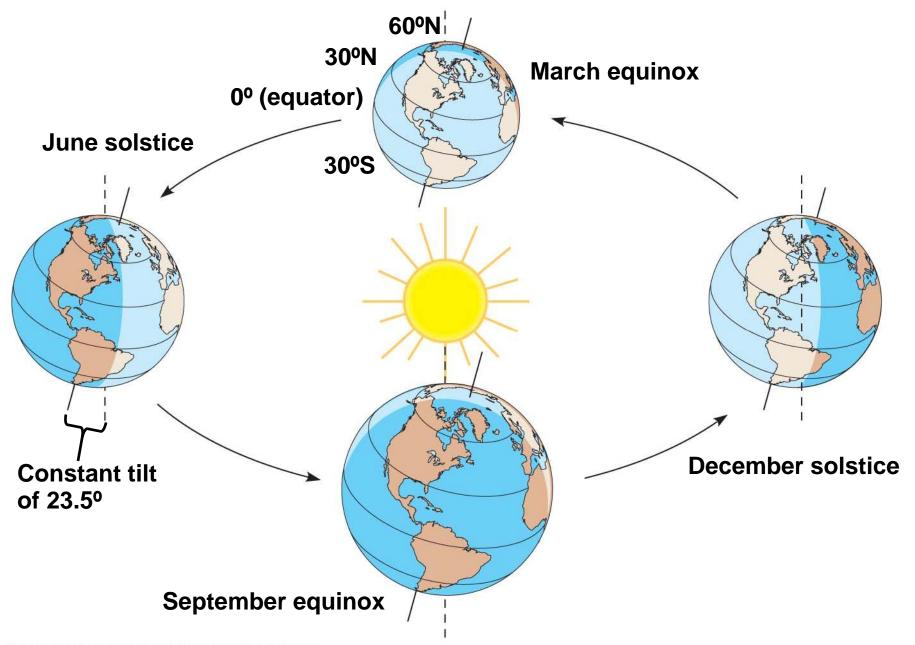


Copyright © 2008 Pearson Education, Inc., publishing as Pearson Benjamin Cummings.

September equinox



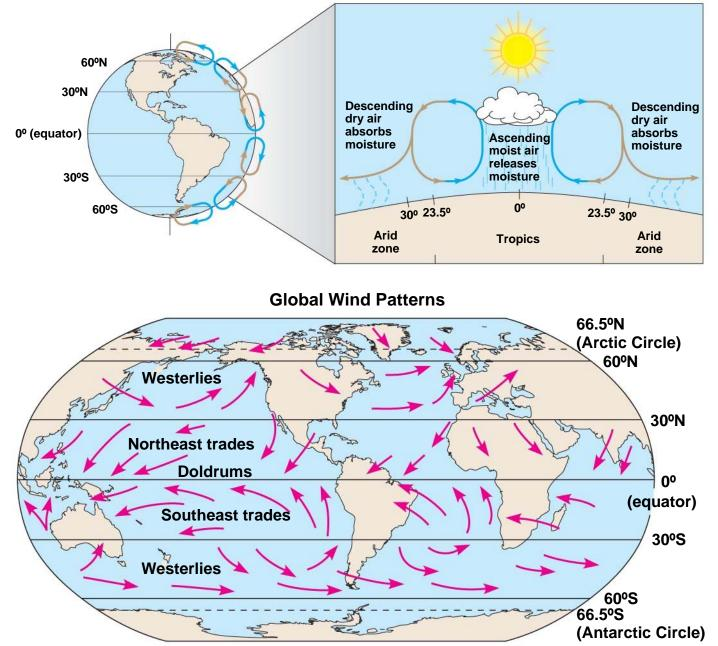
 Seasonal variations of light and temperature increase steadily toward the poles Fig. 52-10c



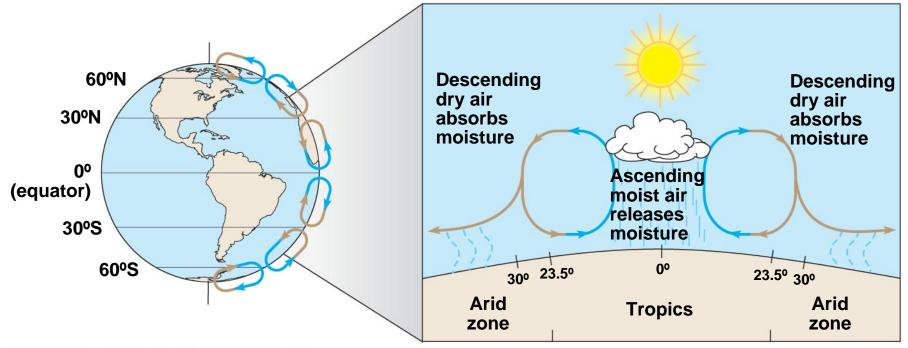
- Global air circulation and precipitation patterns play major roles in determining climate patterns
- Warm wet air flows from the tropics toward the poles

Fig. 52-10d

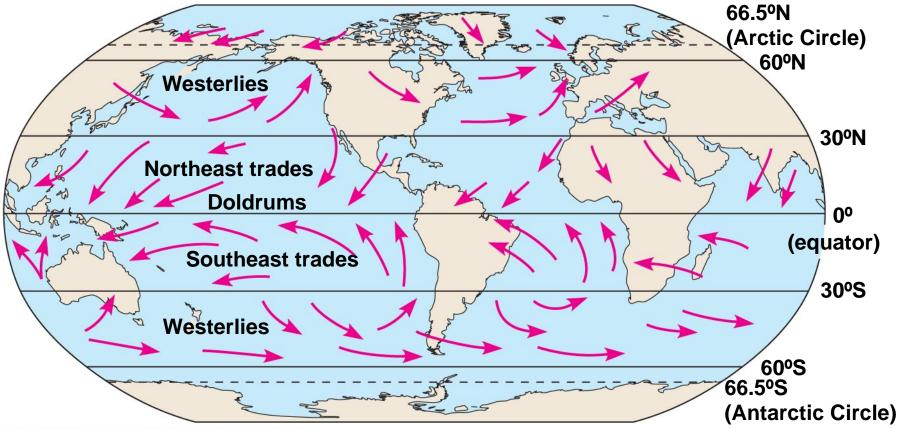
Global Air Circulation and Precipitation Patterns



Copyright © 2008 Pearson Education, Inc., publishing as Pearson Benjamin Cummings.



- Air flowing close to Earth's surface creates predictable global wind patterns
- Cooling trade winds blow from east to west in the tropics; prevailing westerlies blow from west to east in the temperate zones



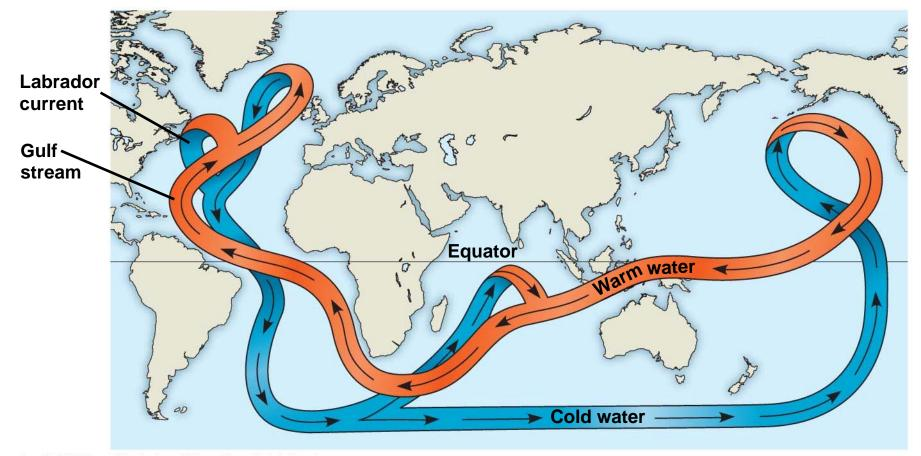
Copyright © 2008 Pearson Education, Inc., publishing as Pearson Benjamin Cummings.

Regional, Local, and Seasonal Effects on Climate

- Proximity to bodies of water and topographic features contribute to local variations in climate
- Seasonal variation also influences climate

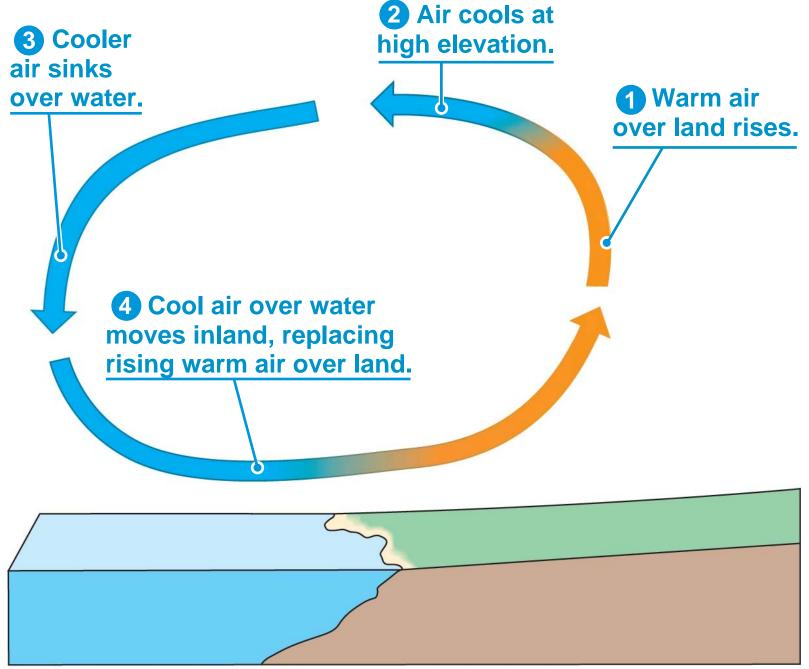
Bodies of Water

- The Gulf Stream carries warm water from the equator to the North Atlantic
- Oceans and their currents and large lakes moderate the climate of nearby terrestrial environments



Copyright © 2008 Pearson Education, Inc., publishing as Pearson Benjamin Cummings.

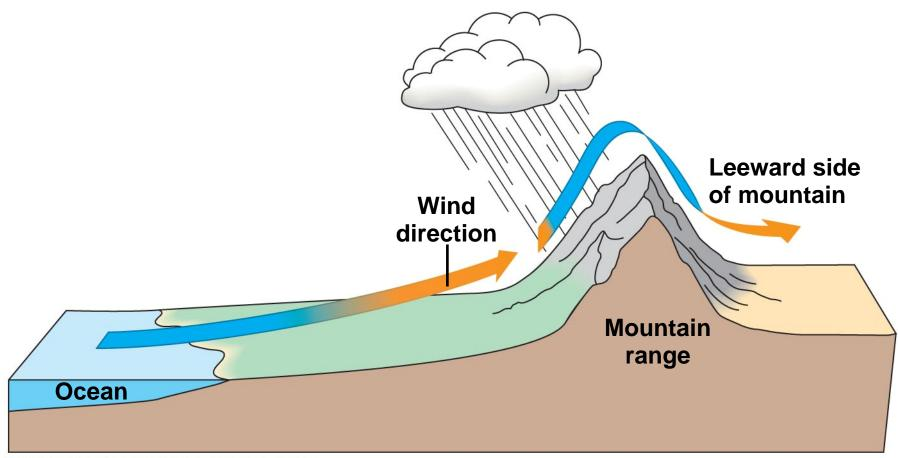
- During the day, air rises over warm land and draws a cool breeze from the water across the land
- As the land cools at night, air rises over the warmer water and draws cooler air from land back over the water, which is replaced by warm air from offshore



Mountains

- Mountains have a significant effect on
 - The amount of sunlight reaching an area
 - Local temperature
 - Rainfall
- Rising air releases moisture on the windward side of a peak and creates a "rain shadow" as it absorbs moisture on the leeward side

Fig. 52-13



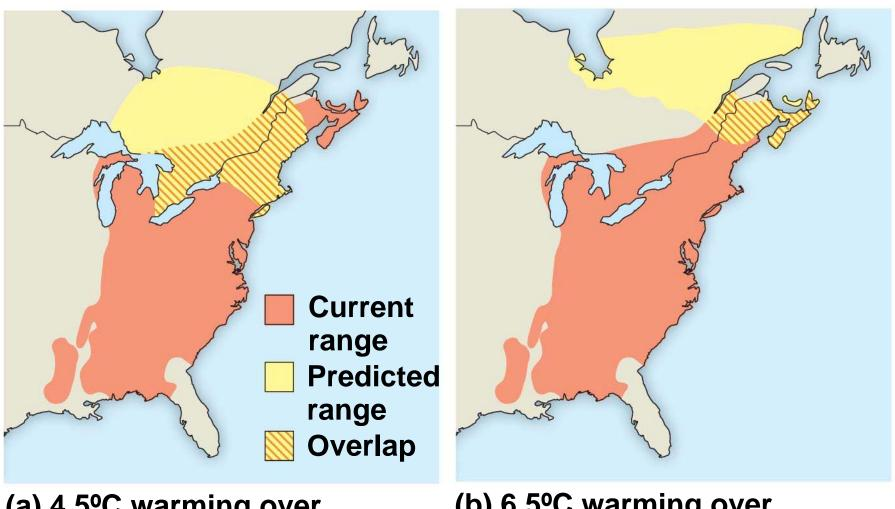
Seasonality

- The angle of the sun leads to many seasonal changes in local environments
- Lakes are sensitive to seasonal temperature change and experience seasonal turnover

Microclimate

 Microclimate is determined by fine-scale differences in the environment that affect light and wind patterns

- Global climate change will profoundly affect the biosphere
- One way to predict future global climate change is to study previous changes
- As glaciers began retreating 16,000 years ago, tree distribution patterns changed
- As climate changes, species that have difficulty dispersing may have smaller ranges or could become extinct

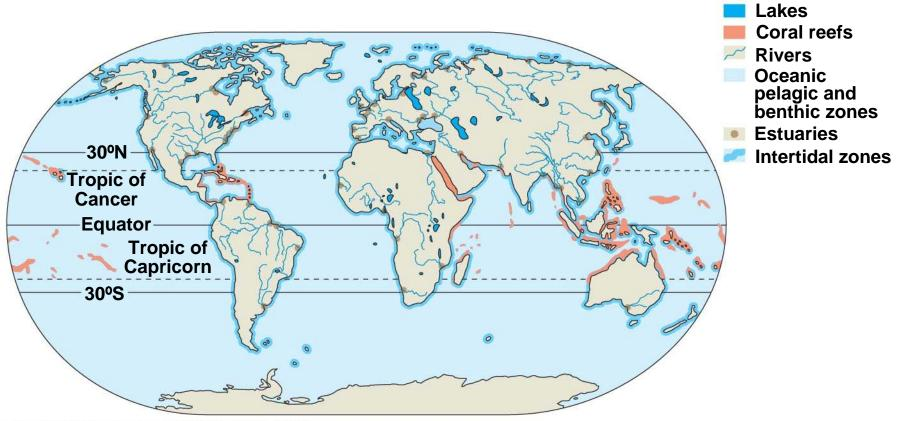


(a) 4.5°C warming over next century (b) 6.5°C warming over next century

Concept 52.3: Aquatic biomes are diverse and dynamic systems that cover most of Earth

- Biomes are the major ecological associations that occupy broad geographic regions of land or water
- Varying combinations of biotic and abiotic factors determine the nature of biomes

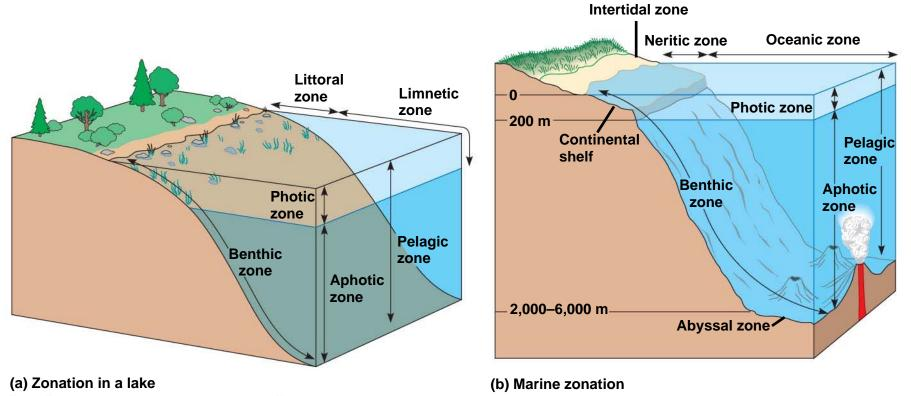
- Aquatic biomes account for the largest part of the biosphere in terms of area
- They can contain fresh water or salt water (marine)
- Oceans cover about 75% of Earth's surface and have an enormous impact on the biosphere

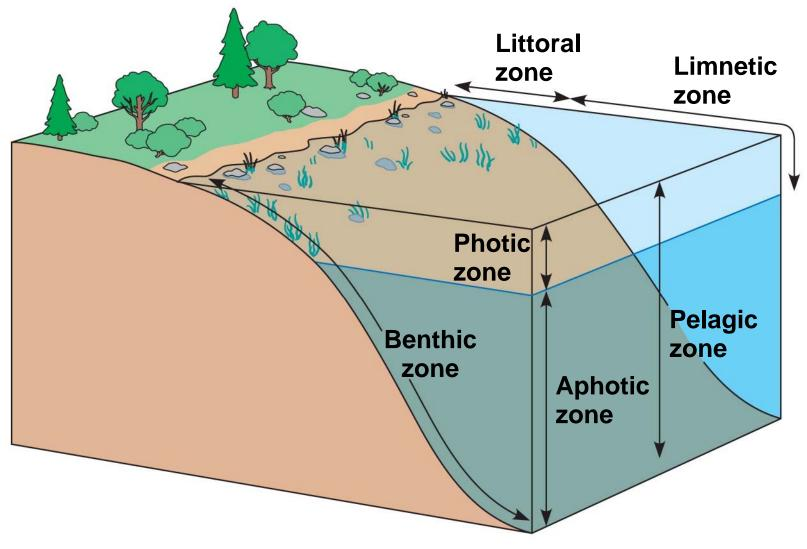


Copyright © 2008 Pearson Education, Inc., publishing as Pearson Benjamin Cummings.

Stratification of Aquatic Biomes

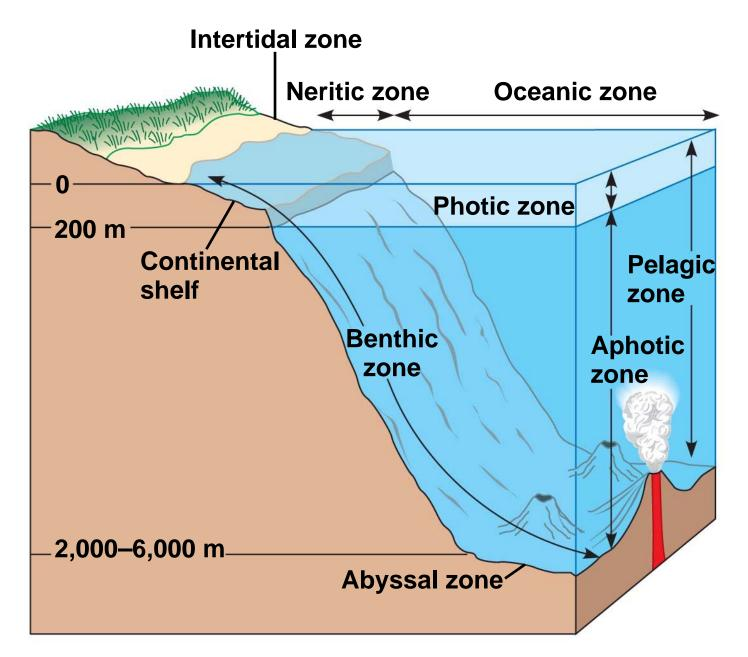
 Many aquatic biomes are stratified into zones or layers defined by light penetration, temperature, and depth





(a) Zonation in a lake

Fig. 52-16b

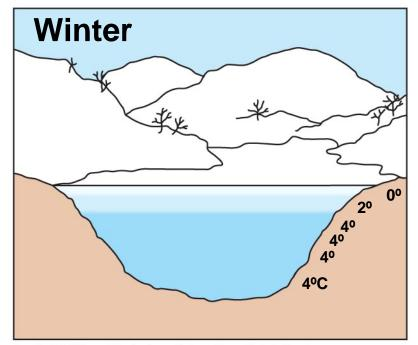


(b) Marine zonation

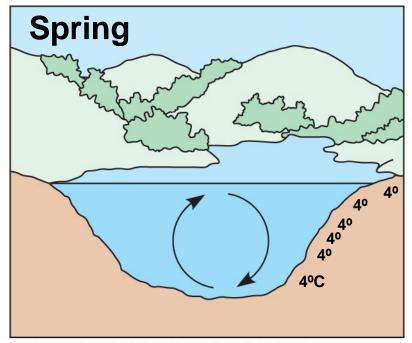
- The upper photic zone has sufficient light for photosynthesis while the lower aphotic zone receives little light
- The organic and inorganic sediment at the bottom of all aquatic zones is called the benthic zone
- The communities of organisms in the benthic zone are collectively called the **benthos**
- **Detritus**, dead organic matter, falls from the productive surface water and is an important source of food

• The most extensive part of the ocean is the **abyssal zone** with a depth of 2,000 to 6,000 m

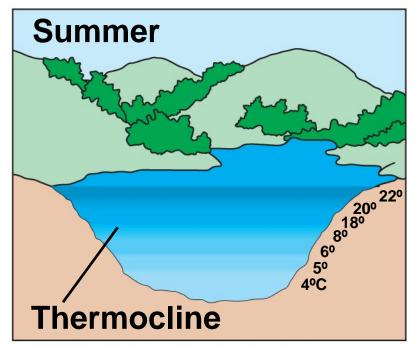
- In oceans and most lakes, a temperature boundary called the thermocline separates the warm upper layer from the cold deeper water
- Many lakes undergo a semiannual mixing of their waters called **turnover**
- Turnover mixes oxygenated water from the surface with nutrient-rich water from the bottom



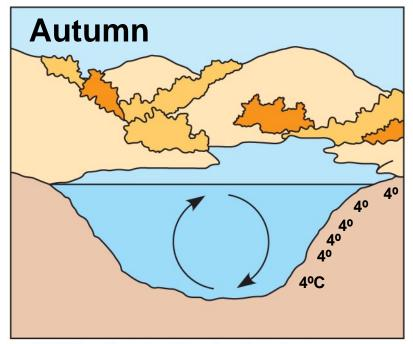
Copyright © 2008 Pearson Education, Inc., publishing as Pearson Benjamin Cummings.



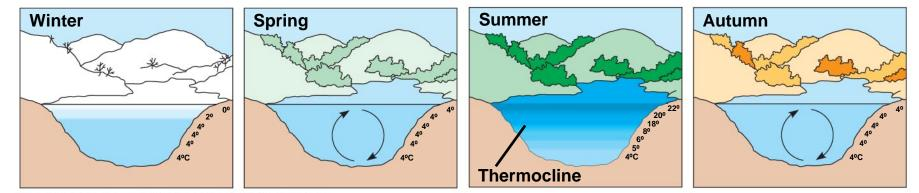
Copyright © 2008 Pearson Education, Inc., publishing as Pearson Benjamin Cummings.



Copyright © 2008 Pearson Education, Inc., publishing as Pearson Benjamin Cummings.



Copyright © 2008 Pearson Education, Inc., publishing as Pearson Benjamin Cummings.



Copyright © 2008 Pearson Education, Inc., publishing as Pearson Benjamin Cummings.


Aquatic Biomes

 Major aquatic biomes can be characterized by their physical environment, chemical environment, geological features, photosynthetic organisms, and heterotrophs

Lakes

- Oligotrophic lakes are nutrient-poor and generally oxygen-rich
- Eutrophic lakes are nutrient-rich and often depleted of oxygen if ice covered in winter
- Rooted and floating aquatic plants live in the shallow and well-lighted littoral zone

 Water is too deep in the limnetic zone to support rooted aquatic plants; small drifting animals called zooplankton graze on the phytoplankton Fig. 52-18a



An oligotrophic lake in Grand Teton National Park, Wyoming

Fig. 52-18b



A eutrophic lake in the Okavango Delta, Botswana

Wetlands

- A wetland is a habitat that is inundated by water at least some of the time and that supports plants adapted to water-saturated soil
- Wetlands can develop in shallow basins, along flooded river banks, or on the coasts of large lakes and seas

 Wetlands are among the most productive biomes on earth and are home to diverse invertebrates and birds



Fig. 52-18c




Okefenokee National Wetland Reserve in Georgia

Streams and Rivers


- The most prominent physical characteristic of streams and rivers is current
- A diversity of fishes and invertebrates inhabit unpolluted rivers and streams
- Damming and flood control impair natural functioning of stream and river ecosystems

Fig. 52-18d



A headwater stream in the Great Smoky Mountains

Fig. 52-18e



The Mississippi River far from its headwaters

Estuaries


- An estuary is a transition area between river and sea
- Salinity varies with the rise and fall of the tides
- Estuaries are nutrient rich and highly productive
- An abundant supply of food attracts marine invertebrates and fish

Video: Flapping Geese

Copyright © 2008 Pearson Education, Inc., publishing as Pearson Benjamin Cummings

PLAY

Fig. 52-18f



An estuary in a low coastal plain of Georgia

Intertidal Zones

- An intertidal zone is periodically submerged and exposed by the tides
- Intertidal organisms are challenged by variations in temperature and salinity and by the mechanical forces of wave action
- Many animals of rocky intertidal environments have structural adaptations that enable them to attach to the hard substrate



Rocky intertidal zone on the Oregon coast

Oceanic Pelagic Zone

- The oceanic pelagic biome is a vast realm of open blue water, constantly mixed by winddriven oceanic currents
- This biome covers approximately 70% of Earth's surface
- Phytoplankton and zooplankton are the dominant organisms in this biome; also found are free-swimming animals



Video: Shark Eating a Seal



Open ocean off the island of Hawaii

Coral Reefs

- **Coral reefs** are formed from the calcium carbonate skeletons of corals (phylum Cnidaria)
- Corals require a solid substrate for attachment
- Unicellular algae live within the tissues of the corals and form a mutualistic relationship that provides the corals with organic molecules



Fig. 52-18i

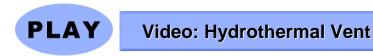


A coral reef in the Red Sea

Marine Benthic Zone

- The marine benthic zone consists of the seafloor below the surface waters of the coastal, or neritic, zone and the offshore pelagic zone
- Organisms in the very deep benthic, or abyssal, zone are adapted to continuous cold and extremely high water pressure

 Unique assemblages of organisms are associated with deep-sea hydrothermal vents of volcanic origin on mid-oceanic ridges; here the autotrophs are chemoautotrophic prokaryotes





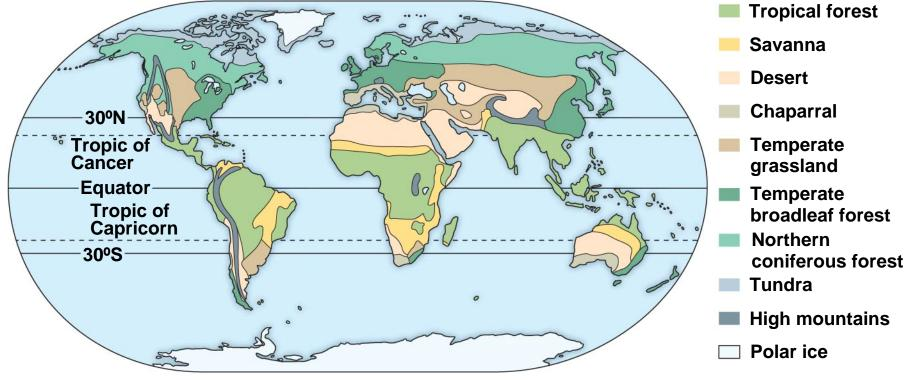
Video: Tubeworms



A deep-sea hydrothermal vent community

Concept 52.4: The structure and distribution of terrestrial biomes are controlled by climate and disturbance

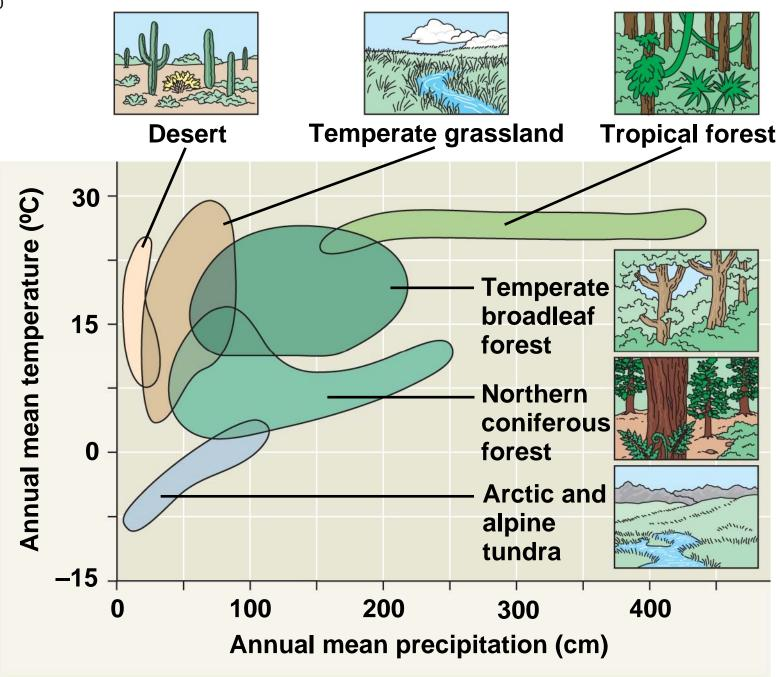
- Climate is very important in determining why terrestrial biomes are found in certain areas
- Biome patterns can be modified by disturbance such as a storm, fire, or human activity



Copyright © 2008 Pearson Education, Inc., publishing as Pearson Benjamin Cummings.

Climate and Terrestrial Biomes

- Climate has a great impact on the distribution of organisms
- This can be illustrated with a climograph, a plot of the temperature and precipitation in a region
- Biomes are affected not just by average temperature and precipitation, but also by the pattern of temperature and precipitation through the year



General Features of Terrestrial Biomes and the Role of Disturbance

- Terrestrial biomes are often named for major physical or climatic factors and for vegetation
- Terrestrial biomes usually grade into each other, without sharp boundaries
- The area of intergradation, called an **ecotone**, may be wide or narrow

- Vertical layering is an important feature of terrestrial biomes, and in a forest it might consist of an upper canopy, low-tree layer, shrub understory, ground layer of herbaceous plants, forest floor, and root layer
- Layering of vegetation in all biomes provides diverse habitats for animals
- Biomes are dynamic and usually exhibit extensive patchiness

Terrestrial Biomes

 Terrestrial biomes can be characterized by distribution, precipitation, temperature, plants, and animals

Tropical Forest

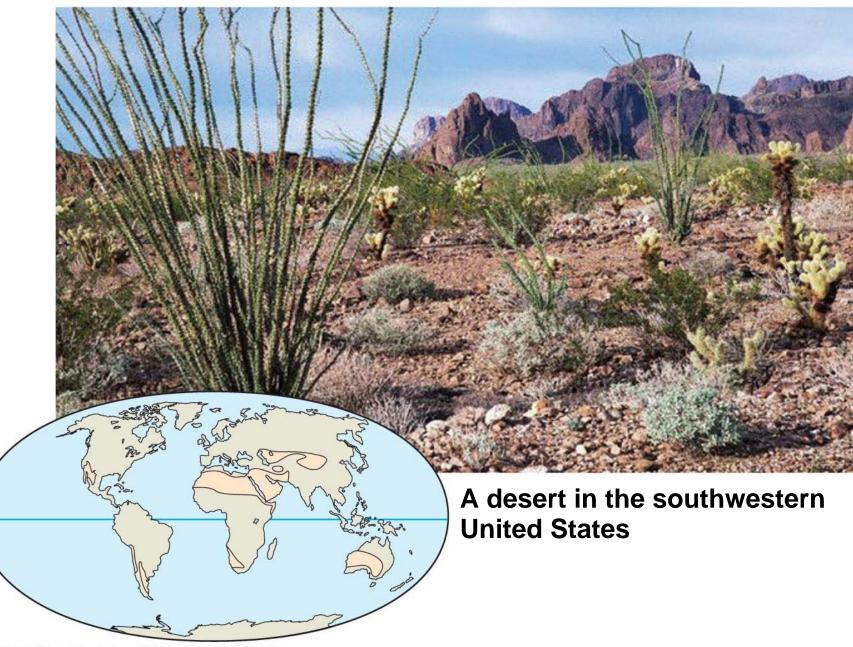
- In tropical rain forests, rainfall is relatively constant, while in tropical dry forests precipitation is highly seasonal
- Tropical forests are vertically layered and competition for light is intense
- Tropical forests are home to millions of animal species, including an estimated 5–30 million still undescribed species of insects, spiders, and other arthropods

Fig. 52-21a



Desert

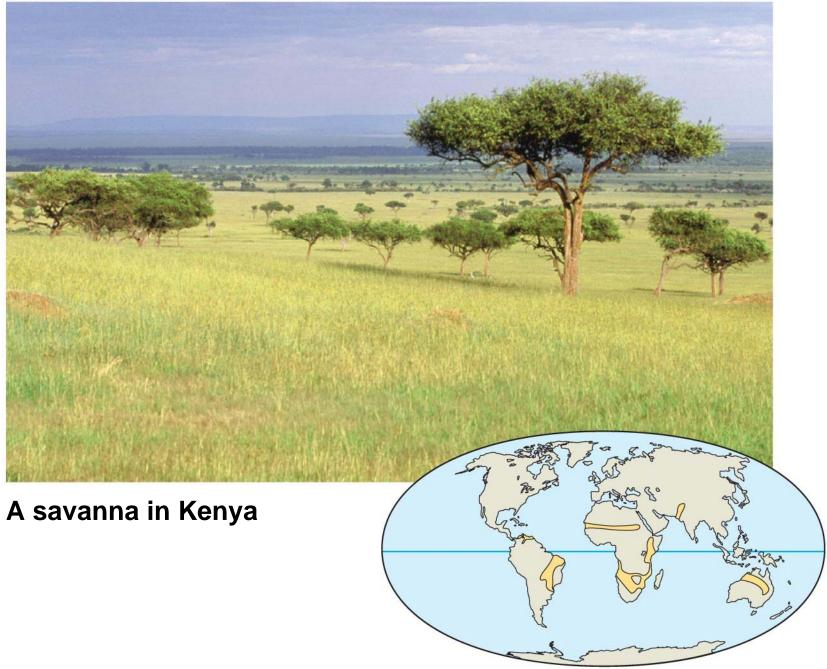
- Precipitation is low and highly variable, generally less than 30 cm per year; deserts may be hot or cold
- Desert plants are adapted for heat and desiccation tolerance, water storage, and reduced leaf surface area
- Common desert animals include many kinds of snakes and lizards, scorpions, ants, beetles, migratory and resident birds, and seed-eating rodents; many are nocturnal



Savanna


- Savanna precipitation and temperature are seasonal
- Grasses and forbs make up most of the ground cover
- Common inhabitants include insects and mammals such as wildebeests, zebras, lions, and hyenas

Fig. 52-21c



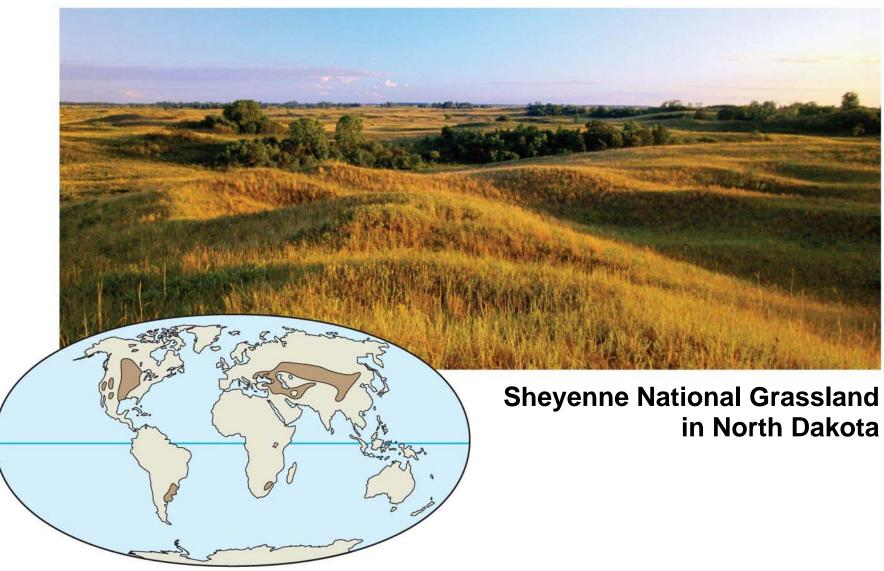
Chaparral

- Chaparral climate is highly seasonal, with cool and rainy winters and hot dry summers
- The chaparral is dominated by shrubs, small trees, grasses, and herbs; many plants are adapted to fire and drought
- Animals include amphibians, birds and other reptiles, insects, small mammals and browsing mammals



Temperate Grassland


- Temperate grasslands are found on many continents
- Winters are cold and dry, while summers are wet and hot
- The dominant plants, grasses and forbs, are adapted to droughts and fire
- Native mammals include large grazers and small burrowers



Northern Coniferous Forest

- The northern coniferous forest, or taiga, extends across northern North America and Eurasia and is the largest terrestrial biome on Earth
- Winters are cold and long while summers may be hot

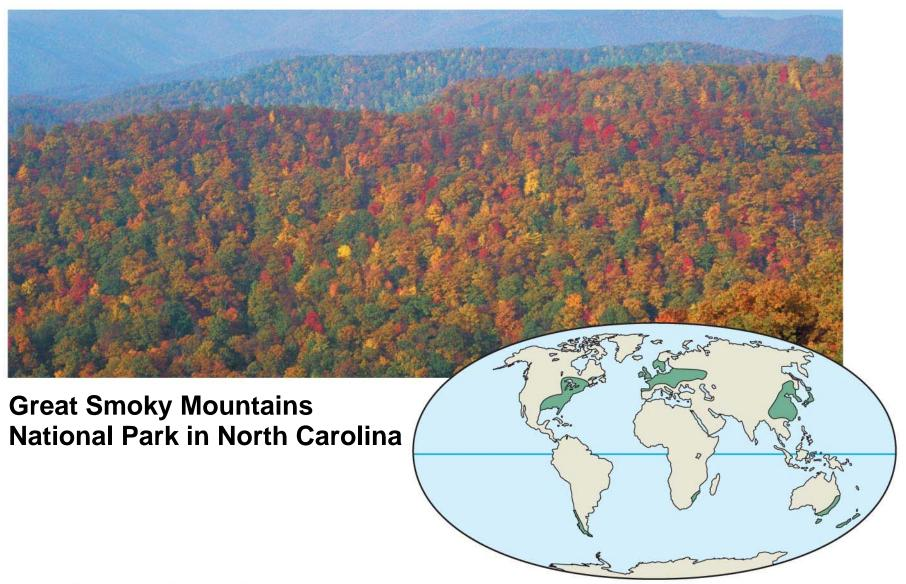
- The conical shape of conifers prevents too much snow from accumulating and breaking their branches
- Animals include migratory and resident birds, and large mammals



Temperate Broadleaf Forest

- Winters are cool, while summers are hot and humid; significant precipitation falls year round as rain and snow
- A mature temperate broadleaf forest has vertical layers dominated by deciduous trees in the Northern Hemisphere and evergreen eucalyptus in Australia

- Mammals, birds, and insects make use of all vertical layers in the forest
- In the Northern Hemisphere, many mammals hibernate in the winter




Tundra

- Tundra covers expansive areas of the Arctic; alpine tundra exists on high mountaintops at all latitudes
- Winters are long and cold while summers are relatively cool; precipitation varies

- Permafrost, a permanently frozen layer of soil, prevents water infiltration
- Vegetation is herbaceous (mosses, grasses, forbs, dwarf shrubs and trees, and lichen) and supports birds, grazers, and their predators

Fig. 52-21h

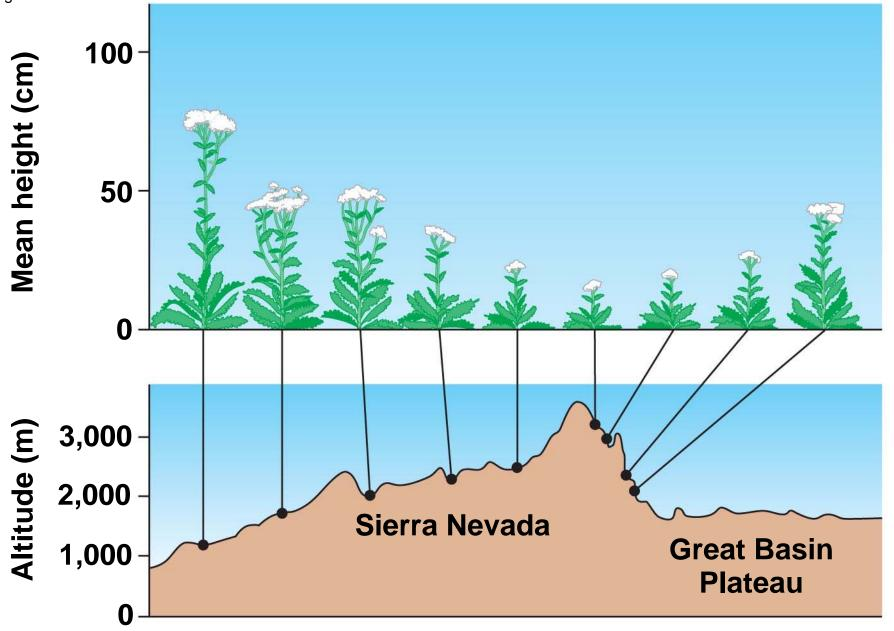




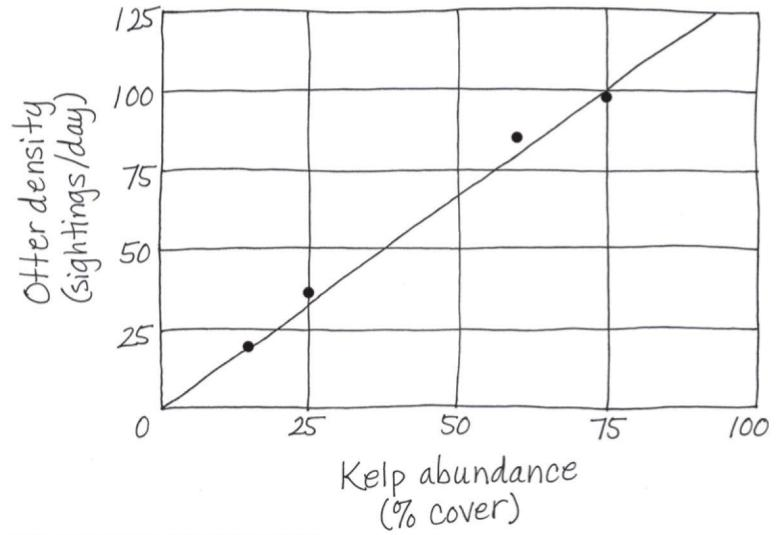
Copyright © 2008 Pearson Education, Inc., publishing as Pearson Benjamin Cummings.

Site	Kelp Abundance (% cover)	Otter Density (# sightings per day)
1	75	98
2	15	18
3	60	85
4	25	36





Seed collection sites



- Distinguish among the following types of ecology: organismal, population, community, ecosystem, and landscape
- 2. Explain how dispersal may contribute to a species' distribution
- 3. Distinguish between the following pairs of terms: potential and actual range, biotic and abiotic factors, macroclimate and microclimate patterns

- 4. Explain how a body of water or mountain range might affect regional climatic conditions
- Define the following terms: photic zone, aphotic zone, benthic zone, abyssal zone, thermal stratification, thermocline, seasonal turnover, climograph, disturbance
- 6. List and describe the characteristics of the major aquatic biomes

- 7. List and describe the characteristics of the major terrestrial biomes
- 8. Compare the vertical layering of a forest and grassland